

M60/M62/M66 Simister Island Interchange

TR010064

ENVIRONMENTAL STATEMENT FIGURES CHAPTER 7 LANDSCAPE AND VISUAL (FIGURE 7.6 REPRESENTATIVE VIEWPOINTS 21-30)

APFP 5(2)(a)

Planning Act 2008

Infrastructure Planning (Applications: Prescribed Forms and Procedure) Regulations 2009





Infrastructure Planning

Planning Act 2008

The Infrastructure Planning (Applications: Prescribed Forms and Procedure) Regulations 2009

M60/M62/M66 Simister Island Interchange

Development Consent Order 202[]

ENVIRONMENTAL STATEMENT FIGURES CHAPTER 7 LANDSCAPE AND VISUAL (FIGURE 7.6 REPRESENTATIVE VIEWPOINTS 21-30)

Regulation Reference	5(2)(a)
Planning Inspectorate Scheme Reference	TR010064
Application Document Reference	TR010064/APP/6.2
	M60/M62/M66 Simister Island Interchange Costain Jacobs Partnership Project Team & National Highways

Version	Date	Status of Version
P02	December 2024	EXAMINATION DEADLINE 4 UPDATE



CONTENTS

Environmental Statement Figures Chapter	7 Landscape and Visual (Figure 7.6
Representative Viewpoints 21-30)	1



Environmental Statement Figures Chapter 7 Landscape and Visual (Figure 7.6 Representative Viewpoints 21-30)

- 1.1.1 This document contains the following figures:
 - Figure 7.6 Representative Viewpoints Photosheets (Representative Viewpoints 21-30)

REPRESENTATIVE VIEWPOINT 21- SUMMER




REPRESENTATIVE VIEWPOINT 21- WINTER



PROJECTION: Cylindrical SHEET SIZE: A1 FIELD OF VIEW:

Development Consent Or	der Numbe	er [
TR0100	64	
Regulation	R	EGULATIC
Purpose of issue:		C
DCO APPLI	CATION	
Scale at A1 (841x594mm)):	
	NTS	(100%
Client:		nat

<image/>				
Development Consent Order Drawing Number	Project: M60/M4	52/M66 SIMISTER ISLAND IN	TERCHANGE	
TR010064/APP/6.2 TION 5(2)(a)	Drawing Title:			
	REPRESE	FIGURE 7.6 NTATIVE VIEWPOINT PHO	OTOSHEETS	
% @ A1, 50% @ A3)	Jacobs No. B36601F0	Client No. HE548642	Rev. P01	
ational ighways	Drawing Number: PIN HF548642	l Originator - IAC	Volume	
ignways	SII	MLT	Type Role Number -SK - L - 0001	





	12 24	and the second	3
Development Consent Orde	er Numbe	er	De
TR01006	4		
Regulation	RE	GULATI	٩O
Purpose of issue			Dr
DCO APPLICA	ATION		S
Scale at A1 (841x594mm):	NTS	(100%	b ((
Client:		na hig	ti

FIELD OF VIEW: 90°(HFoV) x 27°(VFoV)

l 5(2)(a) awing Status: 4- SUITABLE FOR STAGED APPROVAL	Drawing Title: FIGURE 7.6 REPRESENTATIVE VIEWPOINT PHOTOSHEETS					
o A1, 50% @ A3)	Jacobs No. B36601F0	Client No. HE548642	Rev. P01			
onal hways	Drawing Number; PIN HE548642 SII_		Volume - LDC Type Role Number -SK - L - 0001			



REPRESENTATIVE VIEWPOINT 23- WINTER



© Copyright 2023 Jacobs U.K. Limited. The concepts and information contained in this document are the property of Jacobs. Use or copying of this document in whole or in part without the written permission of Jacobs constitutes an infringement of copyright. Limitation: This drawing has been prepared on behalf of, and for the exclusive use of Jacobs' Client, and is subject to, and issued in accordance with, the provisions of the contract between Jacobs and the Client. Jacobs accepts no liability or responsibility whatsoever for, or in respect of, any use of, or reliance upon, this drawing by any third party.

PROJECTION: Cylindrical


PROJECTION: Cylindrical SHEET SIZE: A1 FIELD OF VIEW: 90°(HFoV) x 27°(VFoV)

Locations of representative viewpoints are shown on Figure 7.5: Representative Viewpoints and Photomontage Locations of the Environmental Statement Figures (TR010064/APP/6.2).

Client:	-	na hig	t
Scale at A1 (841x594mm):	NTS	(100%)
DCO APPLIC	ATION		
Purpose of issue:			C
Regulation	R	EGULATI	0
TR01006		51	
Development Consent Orde	er Numbe	⊃r ∣	Г



ghways	SII_	MLT	Type Role Number -SK - L - 0001			
Lional	Drawing Number _{PIN} HE548642	l Originator - JAC	Volume LDC Type Role Number			
6 @ A1, 50% @ A3)	Jacobs No. B36601F0	Client No. HE548642	Rev. P01			
ON 5(2)(a) Drawing Status: S4- SUITABLE FOR STAGED APPROVAL	FIGURE 7.6 REPRESENTATIVE VIEWPOINT PHOTOSHEETS					
TR010064/APP/6.2	M60/M62/M66 SIMISTER ISLAND INTERCHANGE					



REPRESENTATIVE VIEWPOINT 24- WINTER

No winter photo available as lost series of images. Site visit undertaken 11 November 2021.

							VISUALISATION DATA: REPRESEN	TATIVE VIEWPOINT 24- SUMMER
P01	FA	NF	JR	BB	Application Issue	January 2024	VISUALISATION TYPE: Type 1 SEASON: Summer	DIRECTION OF VIEW: 60° from N Notes:
VERSION	Drawn	Check'd	Rev'd	Appr'd	REASON FOR ISSUE	Rev. Date	DATE: 2021 PROJECTION: Cylindrical	
© Copyright 2023 Jacobs U.K. Limited. The concepts and information contained in this document are the property of Jacobs. Use or copying of this document in whole or in part without the written permission of Jacobs constitutes an infringement of copyright. Limitation: This drawing has been prepared on behalf of, and for the exclusive use of Jacobs' Client, and is subject to, and issued in accordance with, the provisions of the contract between Jacobs and the Client. Jacobs accepts no liability or responsibility whatsoever for, or in respect of, any use of, or reliance upon, this drawing by any third party.				os constitutes an infringement of copyright. Limitation: This d oject to, and issued in accordance with, the provisions of the	SHEET SIZE: A1			

VISUALISATION DATA: VIEWPOINT 24- WINTER

REPRESENTATIVE VIEWPOINT 24 SUMMER & WINTER SHEET 24 OF 30

Locations of representative viewpoints are shown on Figure 7.5: Representative Viewpoints and Photomontage Locations of the Environmental Statement Figures (TR010064/APP/6.2).

Development Consent Order Number TR010064	r	Development Consent Order Drawing Number TR010064/APP/6.2	Project: M60/M62/M66 SIMISTER ISLAND INTERCHANGE				
Regulation REGULATION 5(2)(a)			Drawing Title: FIGURE 7.6				
Purpose of issue		Drawing Status:					
DCO APPLICATION		S4- SUITABLE FOR STAGED APPROVAL	REPRESENTATIVE VIEWPOINT PHOTOSHEETS				
Scale at A1 (841x594mm): NTS	(100%	6 @ A1, 50% @ A3)	Jacobs No. B36601F0	Client No. HE548642	Rev. P01		
Client:		tional ghways	Drawing Number _{piN} HE548642 SII_	- Originator - JAC MLT	I Volume - LDC Type I Role -SK - L	_{Number} - 0001	





VERSION Drawn Check'd Rev'd Appr'd REASON FOR ISSUE Rev. Date © Copyright 2023 Jacobs U.K. Limited. The concepts and information contained in this document are the property of Jacobs. Use or copying of this Copyright 2023 Jacobs U.K. Limited. The concepts and information contained in this document are the property of Jacobs. Use or copying of this document in whole or in part without the written permission of Jacobs constitutes an infringement of copyright. Limitation: This drawing has been prepared on behalf of, and for the exclusive use of Jacobs' Client, and is subject to, and issued in accordance with, the provisions of the contract between Jacobs and the Client. Jacobs accepts no liability or responsibility whatsoever for, or in respect of, any use of, or reliance upon, this drawing by any third party.

DATE: 2021 PROJECTION: Cylindrical

PROJECTION: Cylindrical SHEET SIZE: A1 FIELD OF VIEW: 90°(HFoV) x 27°(VFoV)

Locations of representative viewpoints are shown on Figure 7.5: Representative Viewpoints and Photomontage Locations of the Environmental Statement Figures (TR010064/APP/6.2).

Client:		-	na hig	tional Jhways		
		NTS	•	@ A1, 50% @ A3)		
Scale at A1	(841x594mm):					
	DCO APPLICA	ATION		S4- SUITABLE FOR S		
Purpose of	issue:			Drawing Status:		
Regulation		REGULATION 5(2)(a)				
	TR010064			TR010064/		
Developme	nt Consent Orde	er Numbe	er	Development Consent O		

HE548642

Originator JAC

SII_MLT

rawing Number:

HE548642

P01


Volume LDC Type | Role | Number -SK - L - 0001

REPRESENTATIVE VIEWPOINT 26- SUMMER





Development Consent Order Number		
TR0100)64	
Regulation	R	EGULATIC
Purpose of issue		
DCO APPLI	CATION	
Scale at A1 (841x594mm): NTS	(100%
Client:		nat





© Copyright 2023 Jacobs U.K. Limited. The concepts and information contained in this document are the property of Jacobs. Use or copying of this document in whole or in part without the written permission of Jacobs constitutes an infringement of copyright. Limitation: This drawing has been prepared on behalf of, and for the exclusive use of Jacobs' Client, and is subject to, and issued in accordance with, the provisions of the contract between Jacobs and the Client. Jacobs accepts no liability or responsibility whatsoever for, or in respect of, any use of, or reliance upon, this drawing by any third party.

SHEET SIZE: A1 FIELD OF VIEW: 90°(HFoV) x 27°(VFoV)

on Figure 7.5: Representative Viewpoints and Photomontage Locations of the Environmental Statement Figures (TR010064/APP/6.2).

	Development Consent Order Number			Development Cons	
	TR010064		TR0100		
	Regulation	R	EGULATI	ON 5(2)(a)	
	Purpose of is	ssue:		Drawing Status:	
		DCO APPLICATION		S4- SUITABLE F	
	Scale at A1	(841x594mm):			
		NTS	(100%	6 @ A1, 50% @	
	Client:			tional Jhways	

SII_MLT





Development Consent Order Number		
TR01006	64	
Regulation	RI	EGULATIC
Purpose of issue		0
DCO APPLIC	ATION	
Scale at A1 (841x594mm):	NTS	(100%
Client:		nat





Development Consent Order Number		
TRO	10064	
Regulation	R	EGULATIO
Purpose of issue:		[
DCO AP	PLICATION	
Scale at A1 (841x594	mm):	
	΄ NTS	(100%
Client:		nat

REPRESENTATIVE VIEWPOINT 30 - SUMMER

No summer site visit undertaken. New location added at Deadline 4 at the request of ExA, reference ExQ1 LV.1.7.

